

NOAA FISHERIES

Office of Law Enforcement

Equipment and operation of Vessel monitoring systems (VMS)

SEAFDEC Regional PSM Inspector Training Bangkok, Thailand

22-26 July 2019

Global Positioning System - explained

- Network of 27 interconnected satellites that orbit the earth and can determine the exact location of anyone accessing their signals at a given time.
- Receiver is used to interpret signals from these GPS satellites, and can pinpoint the location of a vessel to within a few feet
- GPS information is embedded within:
 - Vessel Monitoring System (VMS)
 - Automatic Identification System (AIS)

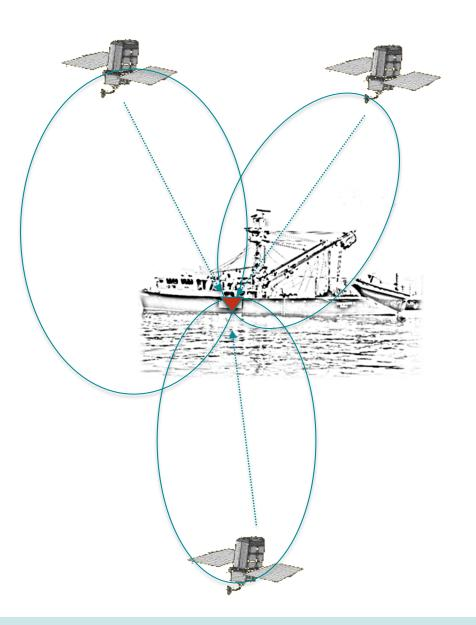


GPS explained

Trilateration

 Measures distance to 3 or more satellites

 Intersection of spheres is the receivers location





Vessel Monitoring System (Data from the vessel to you) **GPS** Satellites Satellites Processing Center Fishing Vessel **Receiving Station** Users

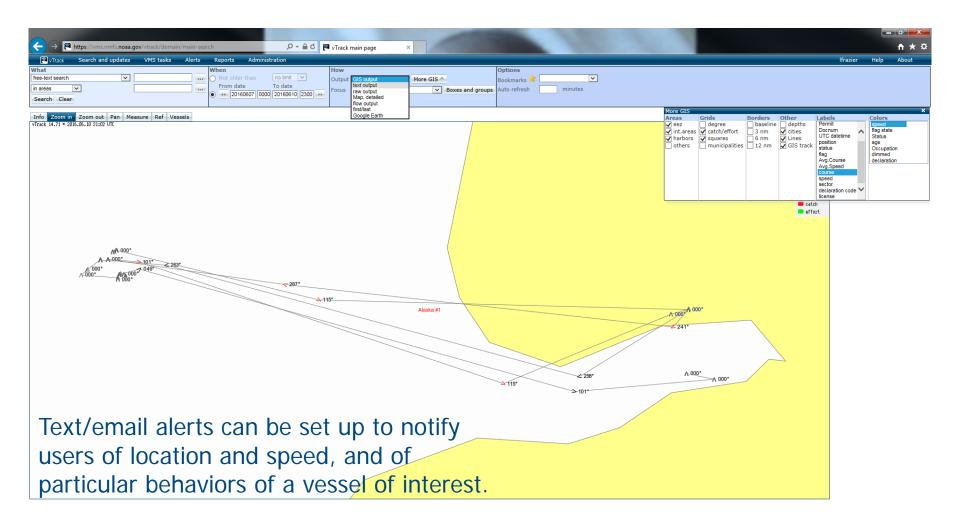
Data Collected

Vessel ID	Xceiver status	Lat	Long	Date	Time	Decla- ration	Vessel name	DOC/ Permit #	Speed	Direction

- VMS data includes
 - (GPS) position reports (Latitude, Longitude)
 - Date and time
 - Speed, course
 - Name and Registry information
 - License / Permit data
 - Gear Declarations

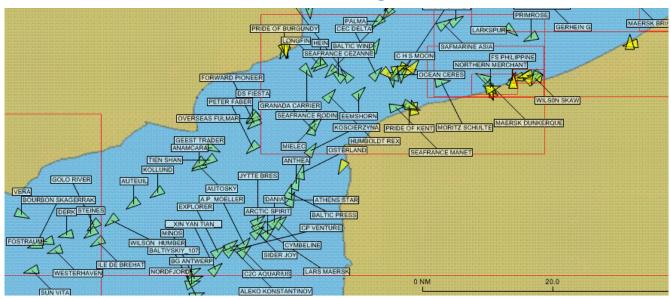


Software System for viewing





Automatic Identification System (AIS)



- Endorsed by the International Maritime Organization
- Maritime safety
- Maritime Domain Awareness provides governments with greater situational awareness of commercial vessels and their cargo

- Operates in the VHF maritime band
- Communicates ship to ship as well as ship to shore
- Transmits information on a real-time, wholly automated basis relating to:
 - ship identification,
 - geographic location,
 - vessel type, and
 - cargo information



VMS Program Goals What does it do for Field Enforcement?

MONITORING
- Detect/Deter



INTEL / PATROL COORDINATION



INVESTIGATIONS
- Document





Benefits of VMS

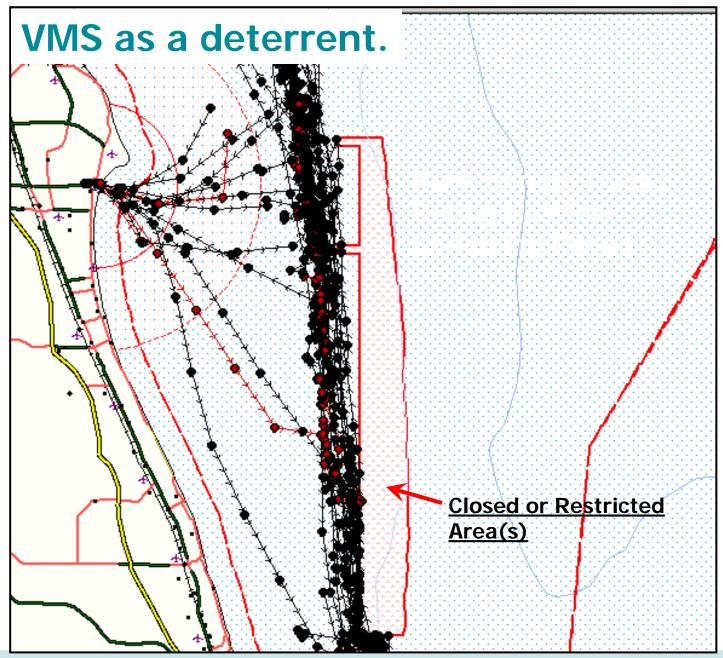
- Improved Surveillance
 - Provides Fleet Location Monitoring for monitored fleets
 - Efficient Directed Response to Suspicious Activity and Violations
 - Efficient coordination for intelligence and patrol resources
- Increased Safety
 - Accurate Position Data Transferred in Near Real-Time
 - Two-Way Communications Capable (newer units have e-mail capability)
- Enhanced Security
 - Rapid Vessel Identification for Search and Rescue Operations



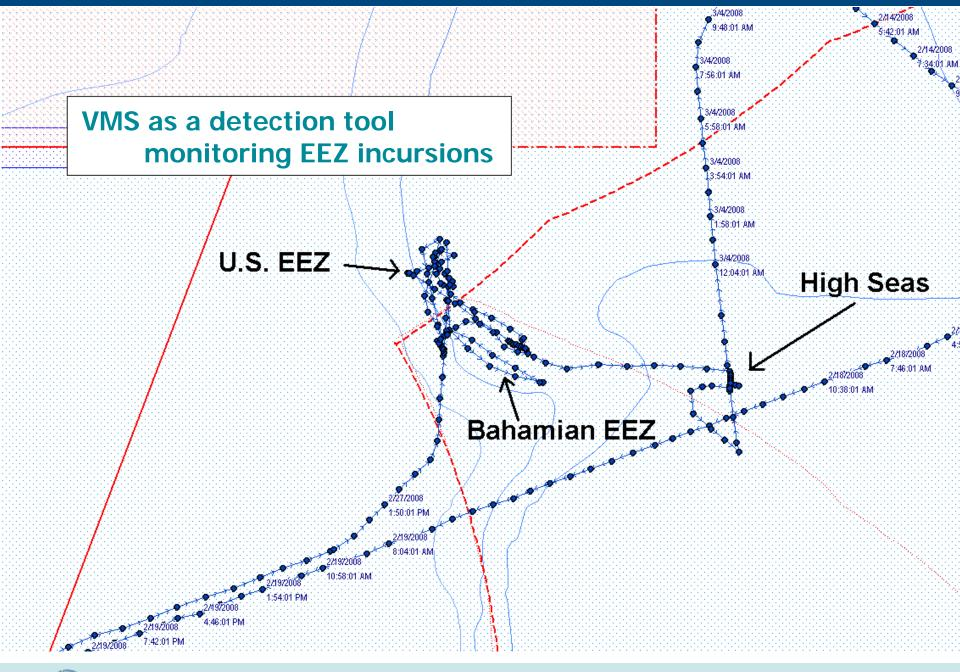
Monitoring

- Detect/deter violations
 - F/Vs in foreign EEZ
 - Managing sensitive areas such as marine protected areas
- Verifying/validating data from other sources
- Monitoring activity and arrivals in port to plan for inspections and investigations
- Supporting Homeland and National Security initiatives











Intelligence Information

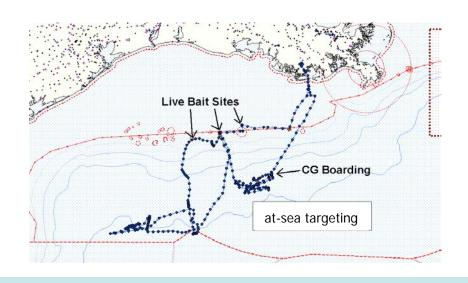
- VMS provides enforcement with valuable intel:
 - Start of fishing season/increased effort
 - Fishing fleet movement
 - Current position of vessels of interest
 - Landing ports
 - Possible increased interaction with ESA species (sea turtles, right/humpback whales)



Patrol Planning / Coordination

- VMS assists in patrol planning/coordination by identifying F/V concentrations
- Patrols compliment VMS by ensuring compliance with VMS requirements (non-reporting, verifying identity)







Investigations

- VMS assists agents with investigations
 - Provides position evidence and historical data
 - Vessels can be tracked for followup investigation, dockside boarding
 - Data can be compared to vessel GPS and logbook information through Track Analysis

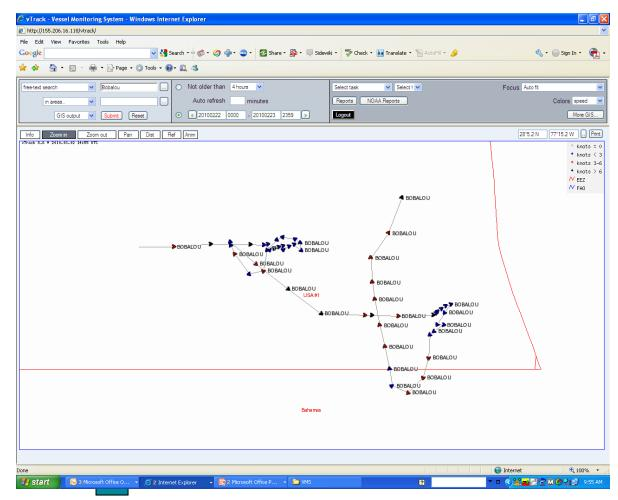






VMS: Track Analysis

- Software displays vessel track data based on position reports, i.e. "connects the dots"
- Speed info important in certain fisheries
 - Trawling
 - Longlining





Track Analysis

- Currently, no case precedence of using VMS to establish a "Fishing Signature"
- VMS data coupled with knowledge of fishing practices and GPS forensics can assist agents/officers with identifying fishing activity
 - Useful for vessel captain/owner interviews
 - In closed area cases where there is an enhanced penalty for fishing in the area
 - Provides GCEL a clear picture of activity

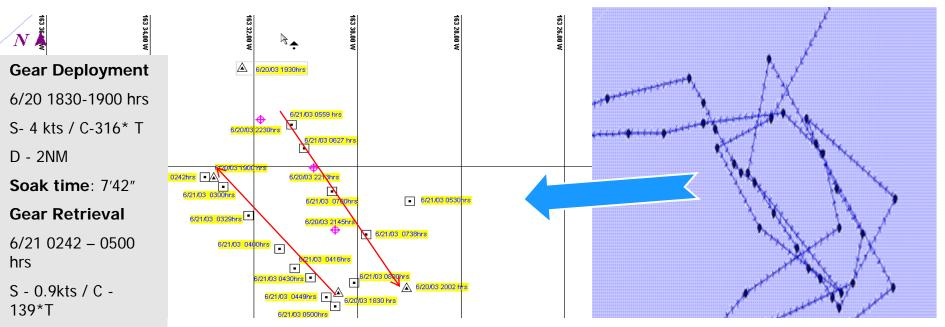


Recognizing Illegal Fishing

Analysis of course, speed and positions demonstrated that the vessel traveled over the same two areas:

- At a speed consistent with setting long line gear,
- At a speed consistent with retrieving long line gear after departing for a period of time consistent with fishing of long line gear.

Bottom characteristics were consistent with the preferred depth habitat for Pacific halibut and not sablefish.



Once confronted with evidence, the Captain did not admit guilt but negotiated a settlement in the case.



VMS under RFMO's and International Agreements



Checklist for Attempting to Determine if a Foreign Vessel Should Be Reporting, and if so, What Entity Should Have Visibility Of The Vessel Positions*

The following series of slides provides a number of items to check while boarding a FFV to determine VMS data flow and whether or not an officer/inspector will be able to view the vessel's track line

VMS requirements and limitations are based on RFMO and national requirements and may vary significantly.



Check The Vessel's Licenses, Authorizations, Vessel Register, and Registration of FV Listings

- FFA list of vessels reporting in VMS (updated daily): https://www.ffa.int/node/42/
 - List shows number of VMS position reports received by FFA's VMS per vessel, per day...if a number shows up in the date box, the vessel's VMS is successfully reporting to FFA – if it is blank, it is/was not reporting to FFA's VMS on that date
- FFA member licenses: https://rimf.ffa.int/rimf/public/license.php
 - Some FFA members do not list licenses here, but vessels listed here should be reporting in VMS to FFA



Check The Vessel's Licenses, Authorizations, Vessel Register, and Registration of FV Listings

- WCPFC Record of Fishing Vessels (RFV): http://www.wcpfc.int/record-fishing-vessel-database
 - This is not a "license list"; it is a list of vessels "authorized" by their flag State to fish for HMS (tuna) on the high seas in the WCPFC Convention Area
 - Vessels on this list should be reporting in VMS to WCPFC, but are generally only "visible" to WCPFC if/when on the high seas in the Convention Area.
 - Vessels on this list should also (in most cases) be reporting in VMS to their flag States (who likely have fuller visibility than WCPFC)
 - Vessels on this list should be reporting to coastal state(s) when within their EEZ (and/or on the high seas within 100 NM outside of the EEZ)



Check/Determine the Vessel's Targeted Species

- If HMS (tuna), it should likely be on one of the lists above (and if it is not on one or more of those lists above, need to check with the vessel's flag State authorities)
- If not HMS (tuna), there may not be a VMS requirement for the vessel (need to check with your own regional or national fisheries authorities if in doubt)



Check Log Books to Determine Where the Vessel Fished on this Trip

- If on the high seas in the WCPFC Area, it should be on at least the WCPFC RFV, & should be visible to Coastal State(s) in within their EEZ
- If in an FFA member EEZ, it should be on at least the FFA RFV, & should be visible to FFA VMS staff



Check the VMS Junction Box (Aka "Black Box") in the Wheel House to Confirm "Power On"

- A very wide variety of VMS units are installed on non-US vessels; some are not easily located/recognized/identified (see examples, in following slides)
- Some captains/vessel masters cannot identify their own VMS units (or reliably determine if they are fully operational)
- Sometimes easiest to start at the VMS antenna and follow the cable back to the wheel house "black box" (that is not always black, and is sometimes inside cabinets)
- Normally the vessel's flag State authorities and/or FFA (if on the FFA VMS list) will be most reliable in confirming a vessel's VMSreporting status/history



VMS units currently type-approved for use by vessels fishing for HMS in the WCPFC Convention Area

CLS Argos MAR-GEV2

CLS Argos MAR-GE

CLS LEO

CLS Thorium TST 100

CLS Triton ADV

Anritsu RSS405A

Furuno Felcomo 12

Furuno Felcom 15

Furuno Felcom 16

Furuno Felcom 19

Furuno Felcom 18

JRC JUE-75C

JRC JUE-85

JRC JUE-95C

JRC JUE-95VM

SATLINK ELB 2000

SATLINK ELB2004

SATLINK NERA Mini-C

Ecuador, Indonesia, Japan, Korea, Philippines, Chinese Taipei

Indonesia, Japan, Korea, Panama, Philippines, Chinese Taipei

Canada, FFA, Korea, Panama, Philippines, Chinese Taipei, USA

Canada, China, FFA, Korea, Philippines, Chinese Taipei, USA

FFA

Japan

China, EU, FFA, Japan, New Caledonia, Panama

China, EU, FFA, Japan, Korea, Chinese Taipei

Canada, China, Ecuador, EU, FFA, Japan, Korea, Panama, Philippines

Japan

EU, Japan

FFA, Japan, Panama

FFA, Japan, Panama

Japan

EU, FFA, Japan, Panama, Chinese Taipei


EU

EU

Philippines



Unit Inspection



Is the:

Unit on and functioning?

Serial Unit # the same as listed on RFMO Vessel Record?

Wires connected and undamaged between unit and antenna?


Is the Antenna blocked from transmitting?







CLS ARGOS MAR-GE & GE V2





CLS LEO

CLS Thorium TST100


Normal display (in wheelhouse)

(note: box is only about 2" wide x 4" high)

Normal display (in wheelhouse)

Power On light





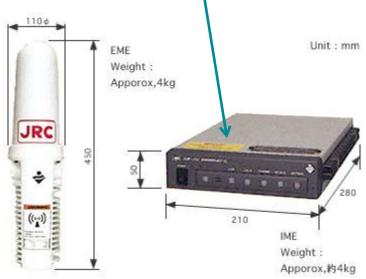


Furuno Felcom-series

JRC 75C



Normal display (in wheelhouse)
Power On & status lights



normal display "black box" in wheelhouse



JRC 95VM


Power On & status lights





Thrane & Thrane 3020C & 3022C & 3026D





3022C "black box" (in wheelhouse)

3020C "black box" (in wheelhouse)
Power On & status lights





3026D (mini) antenna & "black box"



Faria "Watchdog" wheel house components*

Optional Accessories

Faria VTERM™

- 7-inch WWGATFT color display with an integrated touch-screen.
- Use the display for text messaging, forms reporting and e-mail.

2" User Interface

- Displays system status, when unit detects a GPS fix and an open communication channel.
- Can send emergency notifications



Note: this small round indicator's readout, in some cases may be the only indication in the wheel house that the unit is operating

* Note: Faria's "black box" has no lights/indicators & is often installed internally

Faria VTERM™



Other electronic tracking systems devices



Other Electronic Devices

- Electronic devices can provide multiple sources of evidence and can be the most accurate data available in an investigation.
- The ability to identify and secure electronic evidence is essential not only in the present investigation, but also for identifying potential historical violations.
- In addition to Vessel Monitoring Systems (VMS), electronic evidence may be found on devices such as, chart plotters, global positioning systems (GPS), and laptops.






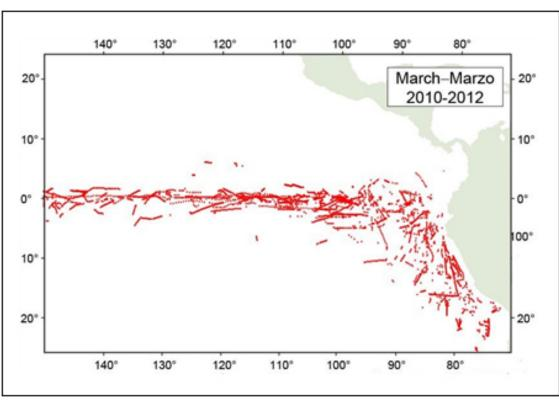
Other Electronic Devices

- Closed Systems (e.g., VMS)
- Open Systems
 - GPS Plotter
 - Radar
 - Sounder
 - Computers
 - Communications equipment
 - Electronic logbooks



Other Electronic Equipment





GPS / VMS Antenna


Fisheries Aggregating Device (FAD)

Tracking

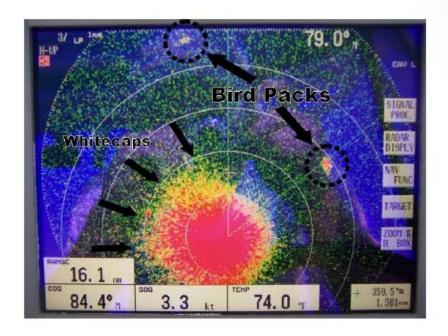


Other Electronic Equipment

Sounders



Bird Radar



Closed Circuit Television (CCTV) and Electronic Monitoring System (EMS)

- Required video monitoring devices
- Non-mandatory units

May have recording device on vessel or in remote location



Screen shot from video footage recording fishing activities onboard fishing vessel Yi Man 3. Photo Credit: Satlink.



GPS Unit

- Global Positioning System
- Maintain independent storage of marks, tracks, routes
- Connected to PC/Laptops used in vessel navigation
- They overwrite the oldest data TURN THEM OFF TO PRESERVE DATA
- Use discretion regarding continued safe operation of the vessel (utilize escort)
- Analysis may be able to reveal if any changes were made to the device and when those changes were made





Personal Computer/Laptop

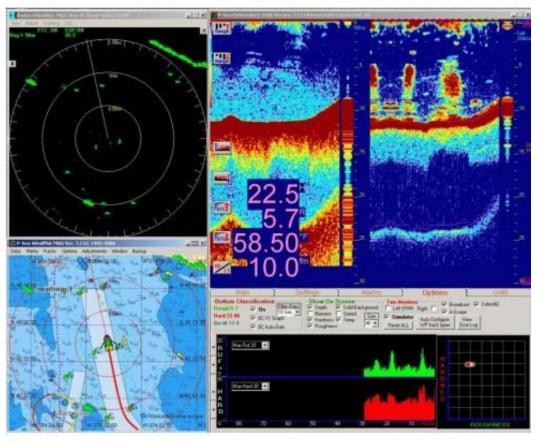
 Uses software to display data received from GPS unit and overlay onto a chart



- Creates a 2nd set of available data
- Identifies what part of the GPS data is most valuable to the captain (ie, it's been saved)
- May identify if there has been obstruction or deletion of data (time/date stamps)
- Provides other data (VMS emails SkyMate)



Chart Plotter



"P-Sea WindPlot is a commercial fishing software program that can display many types of raster and vector nautical charts called moving maps, including; C-Map and Navionics World-Wide vector Charts, MapTech, BSB'S CHS/NDI or NOS/NOAA and our own 2D and 3D bathymetrics. With ARPA Radar ovelay, AIS tracking, FishFinder and Bottom Charactericstic Options"




Sounder/Sonar

SOund NAvigation and Ranging

Used to find and identify objects in the water

Can be used for fish detections and determining seabed conditions





A side-scan sonar image of the passenger freighter Robert E. Lee, collected by the HUGIN 3000 AUV in 2001.



Why electronic information is important

- It can be the most accurate data available in the investigation
- It can provide more detailed vessel signature data (due to reporting frequency)
- GPS data consistently verifies the accuracy of VMS data – helps legally substantiate the data
- It can help uncover historical violations
- It a source to identify when people lie/obstruct
- Know there is always a potential it may exonerate a subject



